## 4<sup>th</sup> Meeting of the Southern Indian Ocean Fisheries Agreement (SIOFA) Scientific Committee

25-29 March 2019, Yokohama, Japan

Relates to agenda item: 03

Working paper Info paper

# Annual National Report: China Delegation of [China]

## Abstract

In the SIOFA convention area, China were operating three different types of fisheries intermittently from 2000 to 2017: Light seining is targeting mackerel and Bramidae family; bottom longline fishery is targeting ruby snapper, etc. and demersal trawl is targeting dories and orange roughy. Since 2018, China has not operated any SIOFA fisheries in the competence area. Based on accumulated data and statistics, this report summarizes fishing activities by China-flagged vessels in the area. It is also deserve noting that China has been authorizing the squid jigging fishery since 2003 in the Indian Ocean, but there are no squid jigging vessels fishing in the SIOFA agreement area. Hence, this report is not involved the jigging fishery in the Indian Ocean. Now, prior to China becomes the SIOFA PARTY and the relevant fishing vessels are listed on the RFV, Chinese Government prohibits all the fishing vessels fishing in the Convention Area targeting for species under the competence of the Agreement .

## Contents

1. Description of fisheries	3
1.1 Demersal trawl fishery	3
1.2 Bottom longline fishery	3
1.3 Light seining fishery	3
2. CATCH, EFFORT AND CPUE SUMMARIES	6
2.1 Demersal trawl fishery	6
2.2 Bottom longline fishery	8
2.3 Light seining fishery	11
3. Fisheries data collection and research activities	13
3.1 Fisheries data collection	13
3.2 Vessel Monitoring System	14
3.3 Research activities	14
4. VME Thresholds and ecological impacts	14
5. Biological sampling and length/age composition of catches	14
6. Description of data verification mechanisms	15
6.1 Trawl fisheries data	15
6.2 Bottom longline fisheries data	16
6.3 Light seining fishery data	16
7. Summary of observer and port sampling programs	16
7.1 Observer program	16
7.2 Port sampling program	16
8. Relevant social and economic information (optional)	16
9. Fishery management of China	16
9.1 Fishing permit	16
9.2 Data reporting	17
9.3 Logbook	17
9.4 VMS	17
9.5 National observer program	
9.6 Communication and Distribution	17
9.7 Annual review by the Government	
Appendix 1 Common, scientific and Chinese names of fishes	

#### 1. Description of fisheries

Under the Authorization of the Chinese Government, from 2000 to 2017, three types of Chinese-flagged fishing vessels i.e. demersal trawlers, bottom longliners, light seiners were operating in the SIOFA area (Figure 1). The number of the fishing vessels during this period was no more than 20. Before 2000, there were no Chinese-flagged fishing vessels in the SIOFA area (Table 1).

Since 2018, China has permitted no Chinese-flagged fishing vessels to fish in the SIOFA convention area for species under SIOFA competence prior to China becomes SIOFA PARTY and the relevant fishing vessels are listed on the RFV. Currently the government is actively preparing for joining the SIOFA and considering submission of its instrument of accession before the Meeting of Parties this year.

#### **1.1 Demersal trawling**

Chinese demersal trawling has been operating in the area now covered by the SIOFA from 2000 to 2002 (Fig.1). No more than two demersal trawlers had caught 179~931 tons of fish annually in the adjacent waters to the Northern SW Indian Ridge (Fig.2). In 2000 and 2001, two vessels operated in 3a and 3b (Southwestern Indian Ridge) of the SIOFA area. In 2002, there was only one vessel operating in the competence area. Since 2003, there have been no Chinese-flagged demersal trawlers fishing in the SIOFA area (Table 1).

#### **1.2 Bottom longlining**

In terms of bottom longlining, two to four longliners were operating in the area now under the competence of SIOFA from 2004 to 2013. From 2004 to 2006, two to four vessels were annually operating in Area 1, 4 and 8. From 2007 to 2013, three to 20 vessels were annually operating Area 1 and 4 (Fig.2, Table 1). The total catch ranges from 126 to 2290 tons. Since 2014, there has been no Chinese bottom longlining in the SIOFA area.

#### **1.3 Light seining**

In 2014, six light seiners started operating in Area 4, 5 and 7 under the authority SIOFA (Fig.2, Table 1). In 2015 the catch of six vessels was 4672 tons and in 2016 that of eight vessels was 1877 tons. In 2017, five vessels operated in the SIOFA Area. The average fishing efforts were only six days per vessel and the catch was 150 tons.

In addition, the Chinese fisheries authority has authorized more than 50 light seiners

(55 in 2017) to operate on the high seas of Indian Ocean<sup>1</sup>, it is quite likely that such vessels may operate in SIOFA area in the future under SIOFA CMMs.

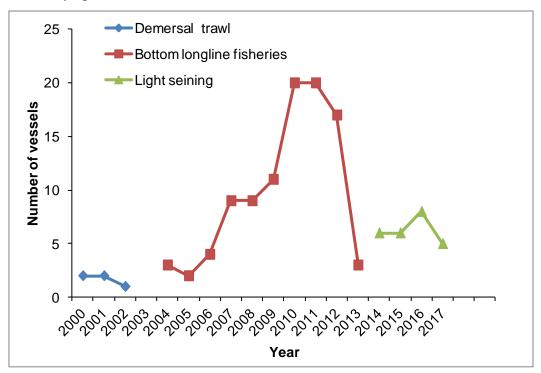


Fig.1 Number of Chinese vessels operating in the SIOFA area from 2000 to 2017

 $<sup>^1</sup>$  Most of such vessels operate in the area above the northern boundary of SIOFA Area, i.e.  $12^\circ~~20^\circ~$  N,  $~56^\circ~~65^\circ~$  E.

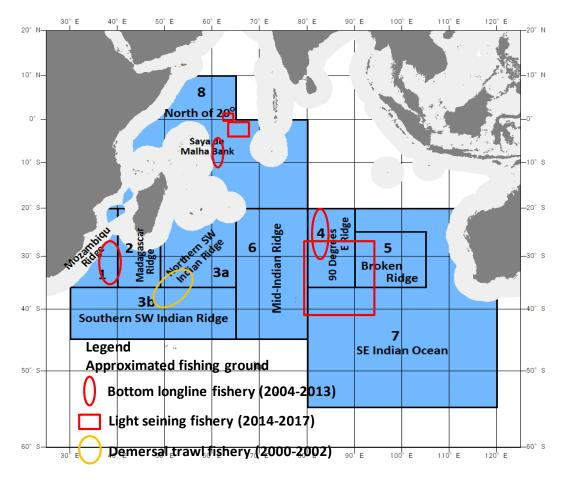


Fig.2 Map of Chinese fisheries in the SIOFA area from 2000 to 2017

	Light sei	ning fishery	Bottom long	gline fishery	Demersal trawl fishery		
	Number of	Total catch	Number of	Total catch	Number of	Total catch	
Year	vessels	(tons)	vessels	(tons)	vessels	(tons)	
2000					2	788	
2001					2	931	
2002					1	179	
2003							
2004			3	360			
2005			2	126			
2006			4	615			
2007			9	1202			
2008			9	1100			
2009			11	1420			
2010			20	2290			
2011			20	1680			
2012			17	974			
2013			3	370			
2014	6	2125					
2015	6	4672					
2016	8	1877					
2017	5	150					
2018							

Table 1 Number of vessels and total catch of Chinese fisheries in the SIOFA Area from 2000 to 2018

## 2. CATCH, EFFORT AND CPUE SUMMARIES

#### 2.1 Demersal trawling

The fishing effort of the Chinese demersal trawling has sharply decreased from 600 hours to 120 hours in from 2000 to 2003 (Fig.3). The CPUE of demersal trawling in 2000 was 1.3 ton/hour, then increased to 1.7 ton/hour and decreased to 1.5 ton/hour (Fig.3).

From 2000 to 2002, the total catch ranged from 179 tons to 931 tons (Table 2). Orange roughy accounts for the highest percentage of catch composition: The catch of the species was 623 tons in 2000 and 710 tons in 2001. But in 2002, the total catch of orange roughy decreased to 72 tons. The CPUE of orange roughy ranged from 0.6 to 1.3 ton/hour in 2000 and 2001. In 2002, the CPUE of orange roughy decreased to 0.6 ton/hour (Fig.4).

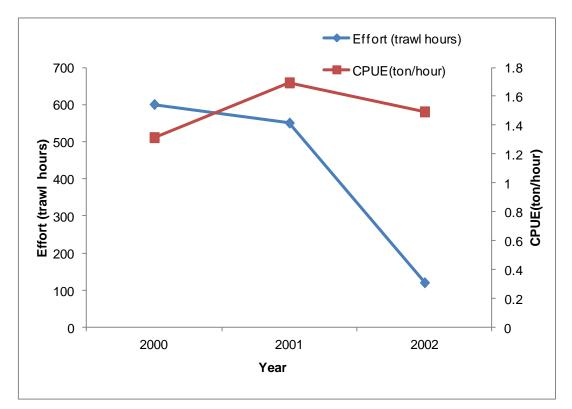


Fig.3 the effort and CPUE of demersal trawling in the SIOFA area from 2000 to 2002

		Chinese name	大西洋胸棘鲷	红金眼鲷	新(异)海鲂 属	少耙后竺鲷	大 洋 拟 五 棘鲷	其它
		English name	Orange roughy	Alfonsino	Dories	Cardinal Fish	Boarfish	others
Year	Total catch (tons)	Scientific name	Hoplostethus atlanticus	Beryx splendens	Genus <i>Neocyttus</i> and Genus <i>Allocyttus</i>	Epigonus telescopus	Pentaceros richardsoni	
2000	788		623	8	148	5	2	2
2001	931		710	7	180	18	9	7
2002	179		72	6.678	96.5	2.84		1

Table 2 Annual catch of demersal trawling in the SIOFA area from 2000 to 2002

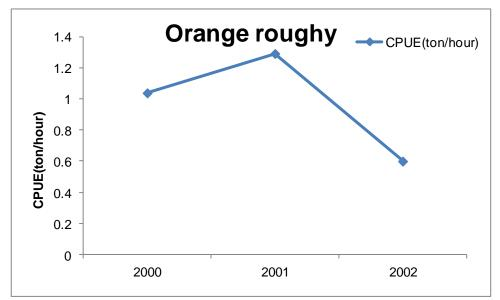


Fig.4 the CPUE of Orange roughy in demersal trawling in the SIOFA area from 2000 to 2002

## 2.2 Bottom longlining

The number of Chinese bottom longliners operated in the SIOFA area ranged from 2 to 20 from 2004 to 2013. Snapper dominated in the catch composition. The total catch ranged from 126 to 2290 tons in table 3. The fishing effort the bottom longlining in the SIOFA area from 2004 to 2013 was from  $995 \times 1000$  hooks (lowest in 2005) to  $12375 \times 1000$  hooks (highest in 2011) (Fig.5).

The bottom longlining also claims for the catch of 2.3 to 38.7 tons of orange roughy. Regarding the bottom longlining data, the following is deserving noting:

1) The historical total catch data of orange roughy from 2004 to 2013 indicated in Table 3 is estimated based on calculation according to the proportion of orange roughy in the total catch in the logbooks of the sampling vessels; and

2) The species was mainly identified and recorded by the sailors on board, mistake in identification maybe as result.

In terms of ruby snapper *Etelis coruscans*, the CPUE in the bottom longlining in the SIOFA area in from 2004 to 2013 was from 4.1 kg/1000 hooks to 10.7 kg/1000 hooks (Fig.6).

		Chinese name	胸棘鲷	阿拉伯小鲷	丝尾红钻鱼	笛鲷类	紫鱼	石斑鱼属	金眼雕属	海鲂类	鲹科	鮨科	其它	
Year	No. of vessels	English name	Orange roughy	Arabian pandora	Ruby snapper	Snapper	Sharptooth jobfish	Grouper	Alfosino	Dories	Family Carangidae	Family Serranidae	others	Total tons
		Scientific name	Hoplostethus atlanticus	Pagillus affinis	Etelis coruscans	Lutjanidae family	Microcanthus strigatus	Epinephelus	Genus Beryx	Genus Neocyttus and Genus Allocyttus	Carangidae	Serranidae		
2004	3		7.2	10	18	240	5	2	11	16	18	16	16	360
2005	2		2.3	6	8	64	4	0.4	1.6	5	24	2	8	126
2006	4		13.5	1	16	485	6	1	18	18	25	10	22	615
2007	9		21.4	3	33	994	9	2	25	12	56	15	32	1202
2008	9		22.8	9	40	890	15	2	28	18	25	20	31	1100
2009	11		19.2	18	20	1050	15	3	25	30	43	42	42	1420
2010	20		35	16	50	1560	18	4	32.1	200	88	68	68	2290
2011	20		38.7	26	65	1232	21	5	30	36	95	78	54	1680
2012	17		29.3	2	42	672	11	5	36	16	70	58	33	974
2013	3		7	4	22	210	3	2	11.1	20	60	10	21	370

Table 3 the catch of bottom longlining in the SIOFA area from 2004 to 2013

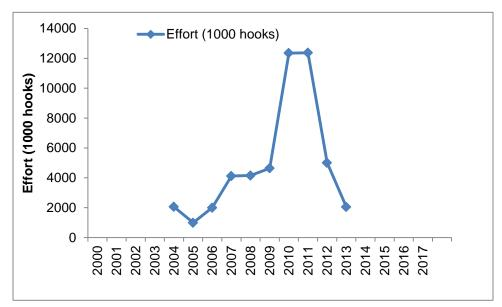


Fig.5 the effort of the bottom longlining in the SIOFA area from 2004 to 2013

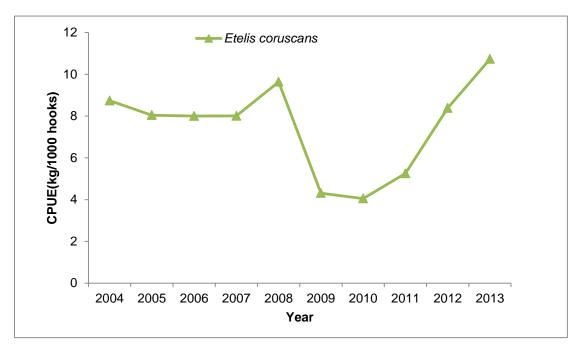


Fig.6 the CPUE of Ruby snapper *Etelis coruscans* of the bottom longlining in the SIOFA area from 2004 to 2013

## 2.3 Light seining

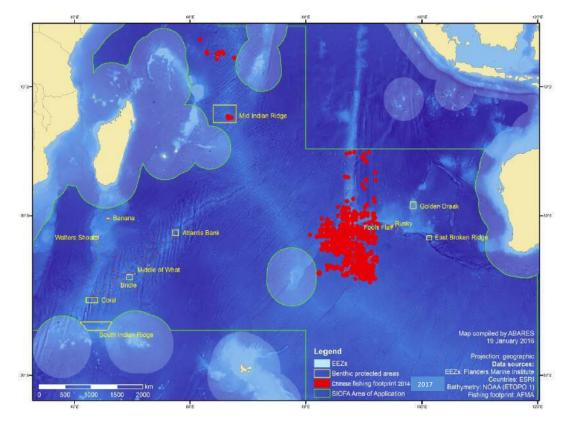


Fig.7 the mainly distribution (red circle •) of Light seining in the SIOFA area from 2014 to 2017

The total effort of the light seining in the SIOFA area from 2014 to 2017 ranged from 300 to 9,583 fishing hours (Fig.8). Special heed shall be given to 2017 with almost 300 hours, i. e. no more than six fishing days, in the competence area. The CPUE (tons/net) has increased from 4.6 to 7.6 from 2014 to 2016, and decreased to 4.8 in 2017 (Fig.9). In terms of all catch composition, pomfret (Bramidae) was dominating. Australia mackerel also accounted for a high percentage from 2014 to 2017 (Table 4). The CPUE of pomfret ranged from 209 kg/hour to 451 kg/hour in light seining in the agreement area from 2014 to 2016 (Fig.10). In 2017, due to the change of fishing ground, the CPUE of pomfret was 40 kg/hour (Fig.10).

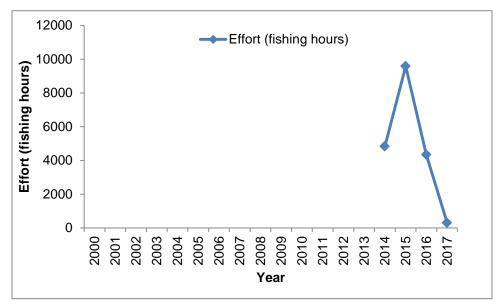


Fig.8 the total effort of the light seining in the SIOFA area from 2014 to 2017

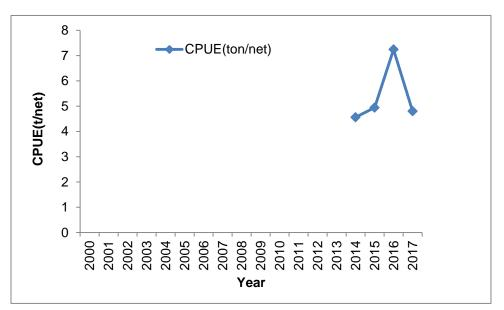


Fig.9 the CPUE (ton/net) of the light seining in the SIOFA area from 2014 to 2017

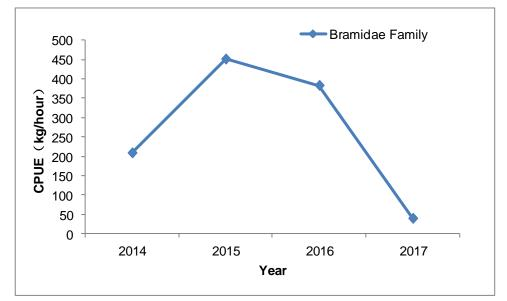


Fig.10 the CPUE (kg/hour) of bramidae in the light seining in the SIOFA area from 2014 to 2017

			8	8							
Year	Total catch (tons)	Chinese name	澳洲鲐	日本鲐	鸢乌贼	乌鲂科	沙丁鱼	鰤属	竹筴鱼	鳀鱼	
		English name	Australia mackerel	Japanese mackerel	Squid	Pomfret	Sardine	Amberjack	Mackerel	Anchovy	others
		Scientific name	Scomber australasicus	Scomber japonicus	Sthenoteuthis oualaniensis	Bramidae <i>falmily</i>	Sardinella and Sardina genus	Seriola	Trachurus	Engraulidae family	
2014	2125		500	18	0	1008	0	76	482	0	41
2015	4671		174	48	8	4321	8	40	0	0	72
2016	1877		153	12	0	1659	0	18	0	3	32
2017	150		132	2	6	12	0	0	1	0	7

Table4 the catch of the light seining in the SIOFA area in from 2014 to 2017

#### 3. Fisheries data collection and research activities

## 3.1 Fisheries data collection

China has established a scientific data collection system. East China Sea Fisheries Research Institute, Chinese Academy of Fishery Sciences (ECSFRI, CAFS) and Shanghai Ocean University (SHOU) are responsible for fisheries data collection, data analysis and scientific research.

Since 2000, the Chinese fisheries authority has been requiring the fishing companies to record the daily catch and fishing effort data in the logbooks of the Chinese-flagged

fishing vessels under their control. Since 2014 in light seining, the fishing hours, number of the fish aggregation bulbs, timespan for net setting, catch of every net set, and number of by-catch, etc. have been required to be recorded. Every fish logbook shall be submitted to ECSFRI and SHOU to analyze the fisheries dynamics. All these light seiners are required to submit its monthly fishing/non-fishing activities, catch data and relevant information to China Overseas Fisheries Association (COFA) since 2016.

#### 3.2 Vessel Monitoring System (VMS)

An automatic location communicator (ALC) is compulsory for each Chinese-flagged fishing vessel. The fishing vessels are obligatory to report their positions at least once for every four hours, altogether six times a day through ALC .Every year, ECSFRI and SHOU scientists and technicians check the accuracy of vessel position of logbooks through the VMS. Most of the ship owners adopt the INMAST-C while a few choose Argos.

## 3.3 Research Activities

ECSFRI and SHOU conduct research for the commercial fisheries in the Indian Ocean since 2000. ECSFRI and SHOU are also responsible for collecting all the logbooks and other available information for the fisheries. ECSFRI researches light seining including CPUE standardization, the relationship between environmental factors and the abundance, etc. SHOU focuses on the fishing ground study for bottom longlining fishery and such study was made in the SIOFA waters in 2005.

From 2016 to 2017, China was also conducting one study for light seining to collect more detailed information in the Indian Ocean (outside the SIOFA area).

#### 4. VME Thresholds and Ecological Impacts

No significant adverse impact by Chinese bottom fishing on VMEs are found, and no interactions with threatened, endangered and protected species are reported for the past bottom fisheries.

Currently, there is no bottom fishing by Chinese-flagged vessels in SIOFA Area that may be detrimental to the VMEs.

#### 5. Biological Sampling and Length/Age Composition of catches

Length frequency of Australia mackerel by Light seiners are presented in Fig. 11. That of ruby snapper by bottom longlining are presented in Fig. 12.

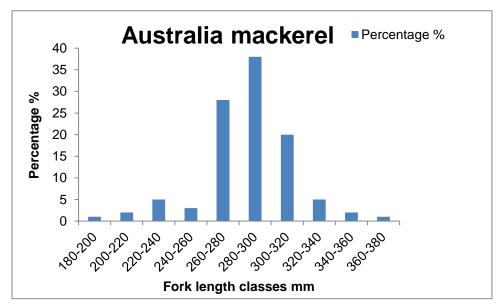


Fig.11 Length Frequency (%) of Australia Mackerel by Chinese Light Seiners in the SIOFA Area

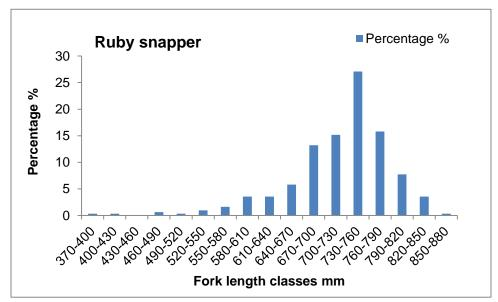


Fig.12 Length Frequency (%) of Ruby Snapper by Chinese Bottom longlining in the SIOFA Area

#### 6. Description of Data Verification Mechanisms

#### 6.1 Trawling Data

Commercial fishing data (logbooks) have been verified by Chinese scientific team and fisheries authority. Monthly catch report of every vessel including total catch, location and net times shall be sent to COFA.

#### 6.2 Bottom Longlining Data

Both the logbooks and observer data have been verified by Chinese scientific team and fisheries authority. Monthly catch report of every vessel including total catch, location and number of hooks shall be sent to COFA.

#### 6.3 Light Seining Data

The logbooks for light seining have been verified by COFA and ECSFRI. Monthly catch report of every vessel including total catch and location shall be sent to COFA. The record in the logbooks includes the net setting time, species and catch, and location, etc. ECSFRI also verifies locations of vessels through VMS.

#### 7. Summary of Observer and Port Sampling Program

#### 7.1 Observer Program

China did not conduct an observer program for demersal trawling from 2000 to 2002 in the Indian Ocean. Neither did China for Light seining fishery from 2014 to 2016. Since 2005 China has been conducting an observer program for bottom longlining.

#### 7.2 Port Sampling Program

China does not have a regular port sampling program for the vessels operating in the Indian Ocean except for tuna fishery. However from 2015 to 2016, China has sampled the catch by light seining.

#### 8. Relevant Social and Economic Information (Optional)

No particular information is reported.

#### 9. Fisheries Management of China

The fisheries in the Indian Ocean are one of the priorities of Chinese overseas fishing and as such the serious measures have been taken to ensure compliance. These measures include but not limited to: fishing permit, VMS, data reporting, logbook, and annual review on the performance of the fishing companies in the previous year, etc.

#### 9.1 Fishing Permit

Each fishing vessel operating in the waters outside the jurisdiction of China must be approved by the Ministry of Agriculture and Rural Affairs (MOARA). Through strict

inspection, the qualified are approved and a high-seas fishing permit is issued to the vessels.

#### 9.2 Data Reporting

Bureau of Fisheries, MOARA pays a high heed to the quality of data collection. An industrial meeting is held under the fisheries authority annually for summarization for the performance of the previous year.

Additionally each overseas fishing vessel is required to submit their fishing data (such as catch and fishing effort by species, month, gear, area, etc.) to COFA, a non-governmental organization, before the deadline every year. Data coverage of catch and effort is 100%.

For overseas fisheries, China has organized different scientific teams responsible for the data collection and verification, sampling, and research, etc.

#### 9.3 Logbook

Each fishing vessel is required to fill in the logbook precisely and the logbook shall be submitted to the institutes designated by Bureau of Fisheries. The monthly catch for main target species shall be reported to COFA.

#### 9.4 VMS

Each fishing vessel is obliged to be equipped an ALC. A technical team verifies the locations of vessels through the VMS platform to monitor the vessels on a real time basis for fisheries management.

#### 9.5 National Observer Program

China has established an observer program for the overseas fisheries. The observers are trained and dispatched by SHOU and ECSFRI each year. The observers collect catch data on board. Each ship owner is obliged to provide necessary assistance for those observers.

#### 9.6 Communication and Distribution

Measures adopted by RFMOs and/or required by the Bureau of Fisheries are communicated to each fishing company and, where appropriate, processing plant in due course either by official order by the central government or by the COFA. Information relating to compliance and safety issues are communicated from time to time by COFA through email, telephone, fax, written documents or other possible means.

## 9.7 Annual Review by the Government

According to the Regulation on Distant Water Fisheries issued in 2003, an annual review on the performance by overseas fishing companies in the previous year is conducted by the MOARA at the beginning of each year.

The review is mainly based on performance of the fishing companies in, *inter alia*, data reporting, VMS, acceptance of national observer, logbook submission and data quality, and compliance of other requirements by either RFMOs or Chinese fisheries authority, etc.

Those companies with faults in the performance review are subject to different penalties by the government based on the order of severity. The most serious is revoking the fishing permit.

#### Appendix 1 Common, scientific and Chinese names of fishes

Common Name Scientific Name	Chinese Name
-----------------------------	--------------

Australia mackerel	Scomber australasicus	澳洲鲐
Japanese mackerel	Scomber japonicus	日本鲭
Orange roughy	Hoplostethus atlanticus	大西洋胸棘鲷
Patagonian toothfish	Dissostichus eleginoides	小鳞犬牙南极鱼
Ruby snapper	Etelis coruscan	丝尾红钻鱼, 又叫长尾滨鲷